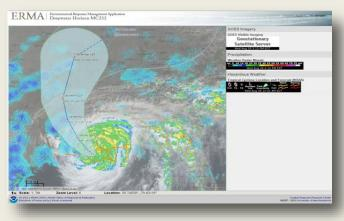
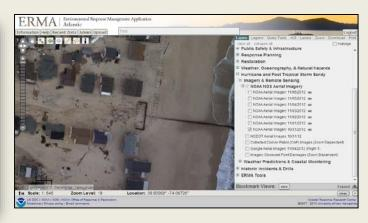




# **ERMA Update**

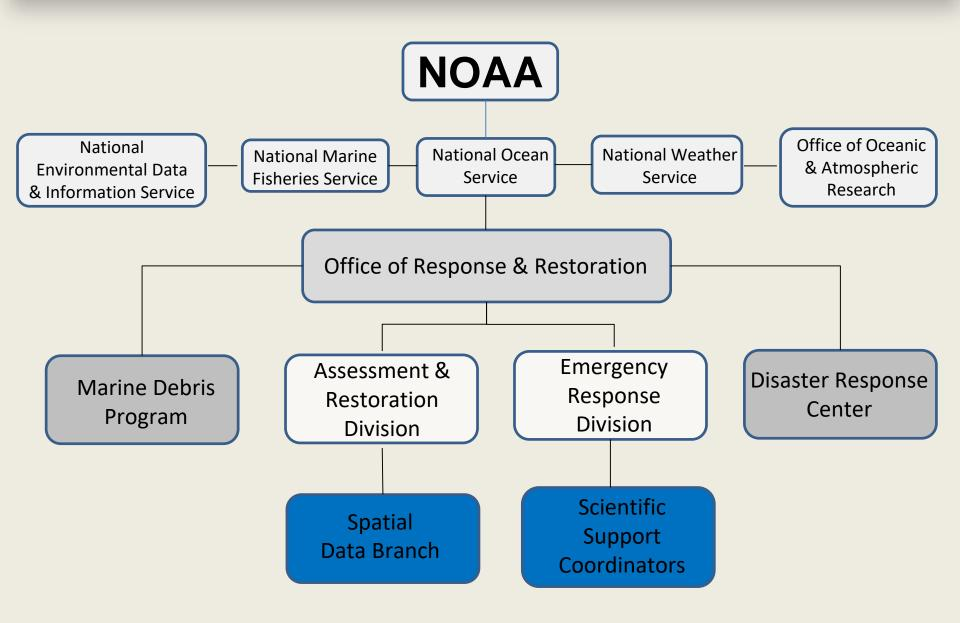






NOAA's Office of Response & Restoration Jay Coady Regional Response Team 2 Meeting June 19th, 2019

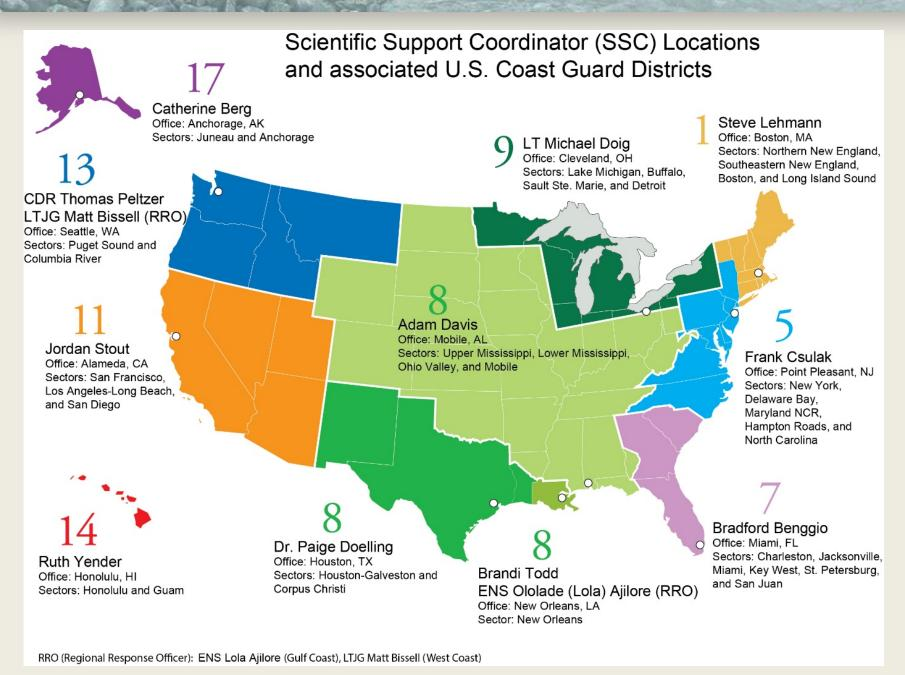
# **Background**



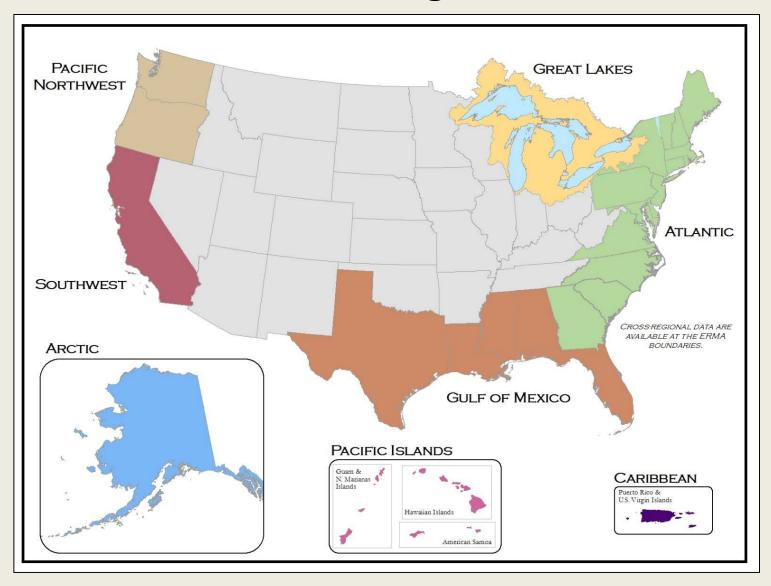


## **ORR Staff locations**



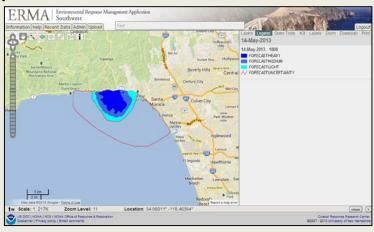


# **ERMA Regions**

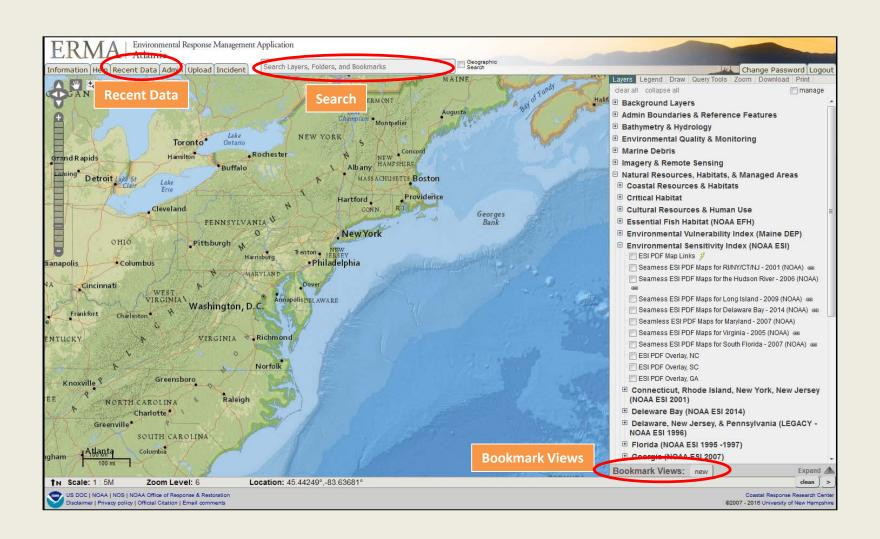


# **Environmental Response**Management Application (ERMA)

- NOAA Common Operating Picture (COP)
- Web-based mapping tool
- Centralized access to information
- Increases communication, coordination, and efficiency
- Prepare for, respond to, assess impacts from incidents or conditions
- Analyze and visualize environmental information relevant to all hazards



# **ERMA Layout: 3 Things...**



# **Accessing ERMA**

## **ERMA** Requires

- Modern browser
  - Firefox, Chrome, Edge
  - Not IE
- Internet connection
- Agency email address
- NOAA Sponsor

#### **ERMA URLs**

- erma.noaa.gov
- erma.noaa.gov/atlantic
- erma.noaa.gov/gulfofmexico
- erma.noaa.gov/greatlakes
- erma.noaa.gov/caribbean
- erma.noaa.gov/northwest
- erma.noaa.gov/arctic
- erma.noaa.gov/pacific
- erma.noaa.gov/southwest

# How to Request an ERMA Account

Click Login on top right of application

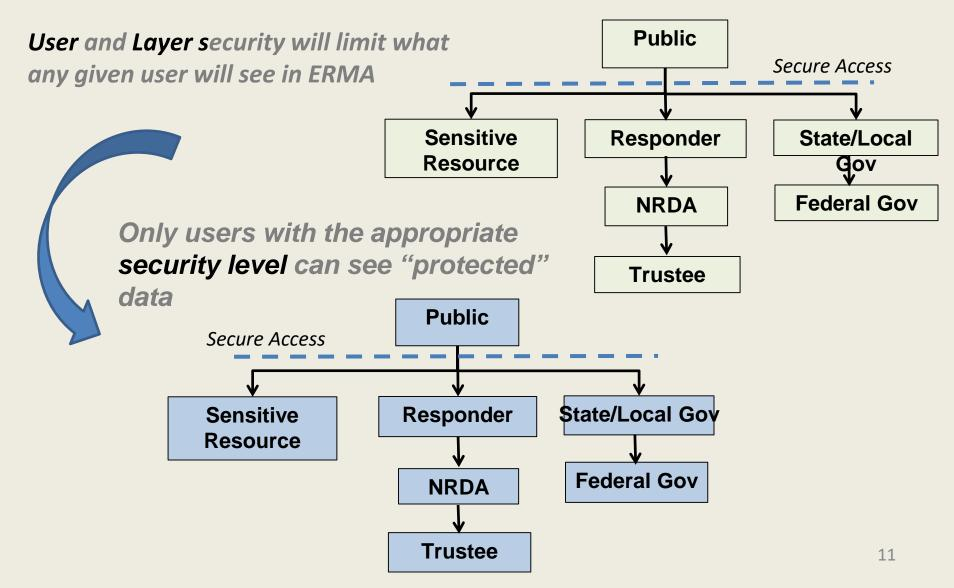


Click <u>Request Account</u>



- Fill out form and hit submit
  - Agency email only
  - Use your SSC as your NOAA sponsor

# **ERMA Layer Security**



# **Data Sharing/Partnerships**

Partnerships and data sharing are key

- USCG/NOAA IAA
- EPA MOA
- BSEE MOUs
- States & other Federal Agencies

# **Formal Data Sharing Plans**

(Incident Name) Response Information Management Plan (This is a Drill)

ŢΞ

#### Information Management Plan

(Incident Name) GIS data, Photography, SCAT, Remote Sensing, and Response Sampling

#### Purpose:

The purpose of this Plan is to address how data and information related to the [Incident Name] (the "Incident"), should be collected, share, and be retained. Information and data generated as a result of the response operations, mitigation efforts, or other similar activities (the "Response") are to be used in support of the Unified Command's Critical Information Requirements (CIRs). This Data Management and Sharing Plan (the "Plan") is meant to ensure continuity of information across the various CIRs and to facilitate sharing amongst the response personnel during the incident, in a manner consistent with the Information Management Handbook (USCG 2014). Furthermore, this plan will set the foundation for access to information and data archival.

Implementation of this plan will:

- Reduce compartmentalized isolation of information within ICS units and sections
- · Memorialize the Signatories understand responsibilities, methods, and resources available
- · Maintain information continuity over time regardless of personnel changes
- · Provide the basis for periodic review, evaluation, and updating of procedures
- Ensure the proper archival of data for post-incident retrieval and analysis

What is covered under this Plan:

This plan includes all incident related documents, Geographic Information Systems (GIS) data, photography, video, remote sensing, response sampling, response databases, and corresponding metadata as described in accompanying appendices.

The incident related information and data that may be excluded under the scope of this plan are:

- 1. Proprietary, confidential, privileged or non-incident related information or data.
- 2. Licensed, sensitive, or cultural resources as determined by data provider.
- Information developed for the sole purpose of the Natural Resource Damage Assessment (NRDA).

The overarching objective of this plan is to facilitate availability of information to all parties involved in the response. The Documentation Unit and Situation Unit were integral to the development of this plan and the establishment of daily documentation and sharing procedures.

Unified Command Signatures:	
United States Coast Guard FOSC	 Date
State Representative	 
Responsible Party (RP)	Date
Responsible Party (RP)	Date

# **USCG Interagency Agreement ERMA**

# **Key Point:**

"Standardize the use of NOAA's **Environmental Response** Management Application (ERMA®) as the Common Operating Picture (COP) for USCG-led training, exercises, oil spill responses and releases of hazardous substances, pollutants, and contaminants"





AN INTERAGENCY AGREEMENT

BETWEEN THE

U.S. DEPARTMENT OF HOMELAND SECURITY
U.S. COAST GUARD
OFFICE OF MARINE ENVIRONMENTAL RESPONSE POLICY

AND THE

U.S. DEPARTMENT OF COMMERCE
NATIONAL OCEANIC AND ATMOSPHERIC ADMINISTRATION
NATIONAL OCEAN SERVICE
OFFICE OF RESPONSE AND RESTORATION

FOR COORDINATION AND FUNDING OF ACTIVITIES REGARDING
UTILIZATION OF THE ENVIRONMENTAL RESPONSE
MANAGEMENT APPLICATION (ERMA) AS A COMMON OPERATING
PICTURE (COP)

NOS Agreement Code: MOA-2017-128/10500 USCG Agreement Code:

# **Data Highlights**

**Abandoned Derelict Vessels** 

Marine Debris

Geographic Response Strategies (GRS)

Coastal & Inland (NY/CA)

Electronic Data Capture

Survey 123


Aerial Imagery/Remote Sensing

- NESDIS
- Drones, Fast turn-around, and Automation

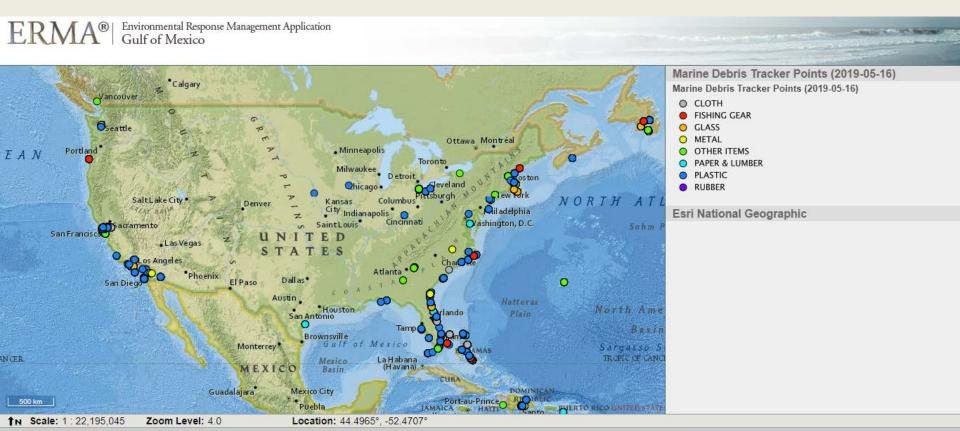
# **Emergency Response to Marine Debris**

- Every event is different
- Debris can threaten navigation, natural resources, and human safety
- 2012 MDP reauthorization included specific language on response mandate
- 2014 began focused effort to conduct response planning
- 2018 Save our Seas Act: authorizes cleanup and response actions from severe marine debris events
- Internal: Developed a response framework and list of core services
- External: Working with relevant agencies to create Regional Response Plans

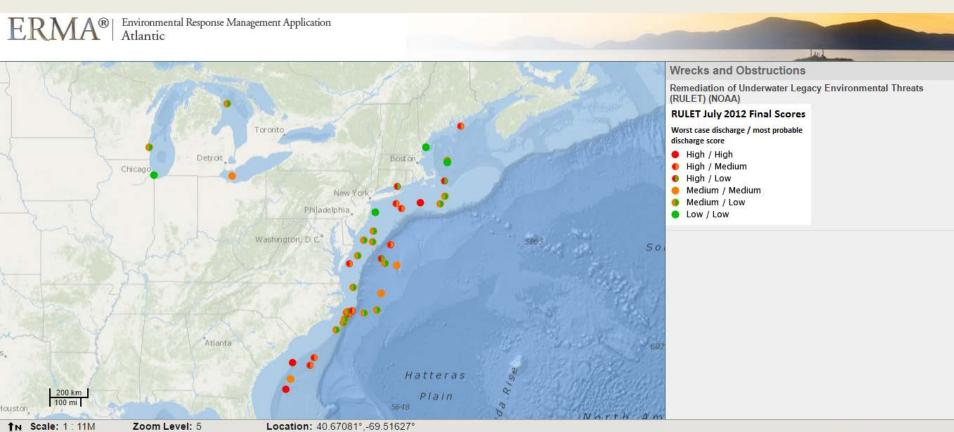




# **Marine Debris Tracker Application**



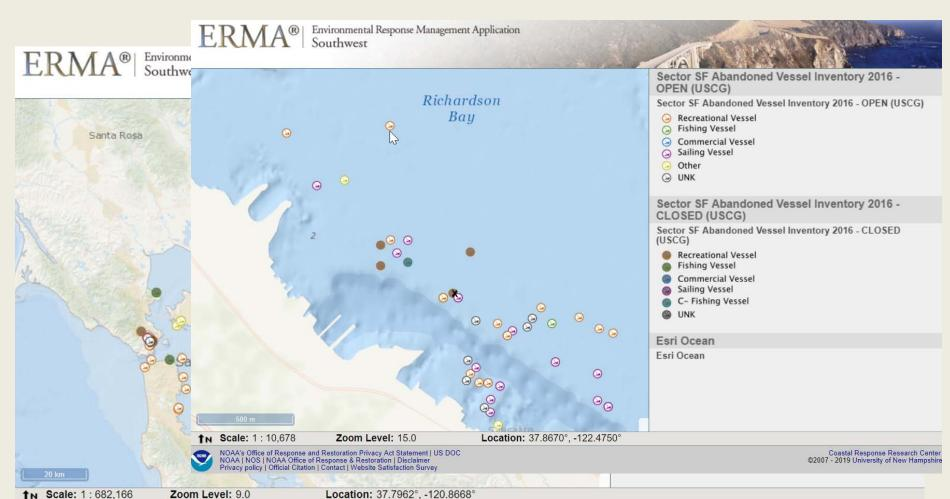
## **NOAA RULET**



US DOC | NOAA | NOS | NOAA Office of Response & Restoration Disclaimer | Privacy policy | Official Citation | Contact

Coastal Response Research Center ©2007 - 2017 University of New Hampshire

# Abandoned and Derelict Vessels (ADV) Sectors San Francisco/San Diego



NOAA's Office of Response and Restoration Privacy Act Statement | US DOC NOAA | NOS | NOAA Office of Response & Restoration | Disclaimer Privacy policy | Official Citation | Contact | Website Satisfaction Survey

# Abandoned and Derelict Vessels (ADV) Sectors San Francisco/San Diego

ID Location: 37.86649, -122.48613

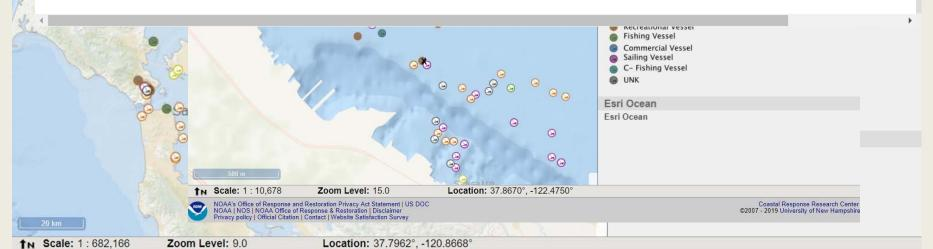
Add Selected Features To Query Tools Tab (Polygons Only)

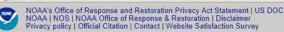
Sector SF Abandoned Vessel Inventory 2016 - CLOSED (USCG) \$ 10

g	id county	date	status	a_dv	vessel_nam	vessel_siz	registrati	resgistrat	vessel_typ	additional	hull_color	house_colo	hull_type	lat	long	photo_
3	Marin	2012-07-12	CLOSED	ADV	HO CHOY	est 30ft	N/A	N/A	Recreational Vessel	power boat	White	UNK	UNK	37.8665	-122.486233	Yes

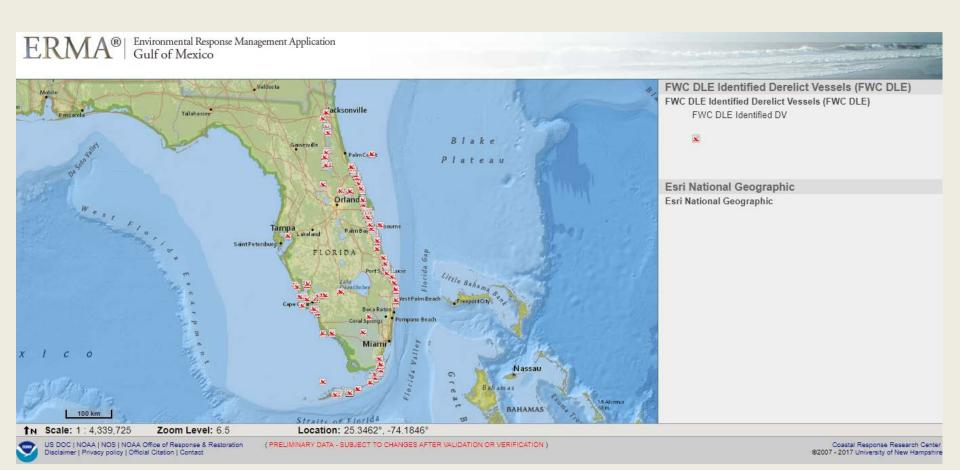
Sector SF Abandoned Vessel Inventory 2016 - OPEN (USCG) 100

_	000	٠. ٠	JI / (Dalle	onou	*****		icoly Lolo	01 =11 (00	7 EN (0000) E										
Ç	gid	id	county	date	status	a_dv	vessel_nam	vessel_siz	registrati	resgistrat	vessel_typ	additional	hull_color	house_colo	hull_type	condition	haznav	latitude	long
1	19	19	San Francisco	2015- 11-04	OPEN	ADV	N/A	35ft	N/A	N/A	UNK		UNK	UNK	UNK	Sunk	No	37.866283	-122.485917
					OPEN			65ft	CF 6587 UF	2013	Sailing Vessel		White	WHITE	CEMENT	Afloat- salvage possible	No	37.866283	-122.485917

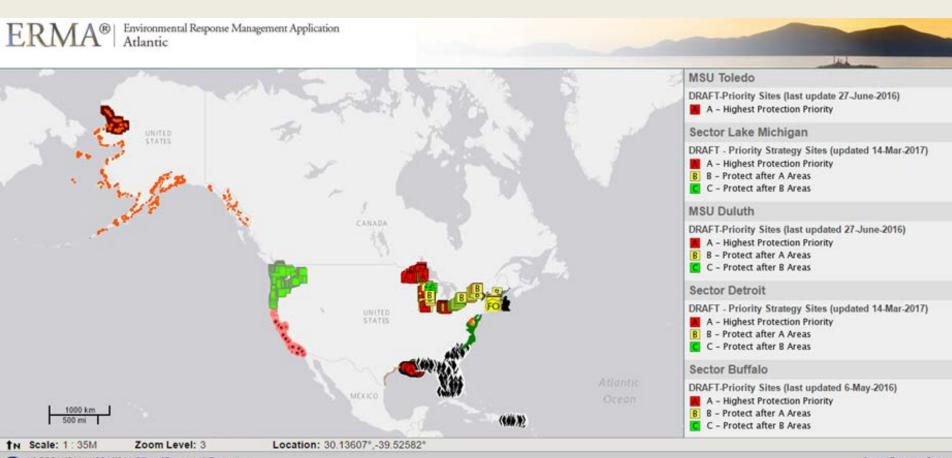




# **Identified Vessels by State of FL 09-28-17**



# Coastal Geographic Response Strategy (GRS) Effort in ERMA



# **Ongoing Coastal GRS Effort in ERMA**

#### Ongoing GRS Status Updates/Training

#### D1/D2 -

Sector Long Island GRS updated July 2018
USCGA added New Haven, New London, Bridgeport,
Hudson, Raritan Bay, Jamaica Bay in 2017/2018
Massachusetts GRP updated April 2018
21 NYS Inland County GRP/GRS added summer 2017

#### D3 -

Sector Maryland/NCR added March 2019 Sector Hamilton Roads added 2018 Sector North Carolina added 2018

#### D8 -

LOSCO GRS updated January 2018
Sector Corpus Christi added 2018
Sector Houston/Galveston added 2018

#### D9 -

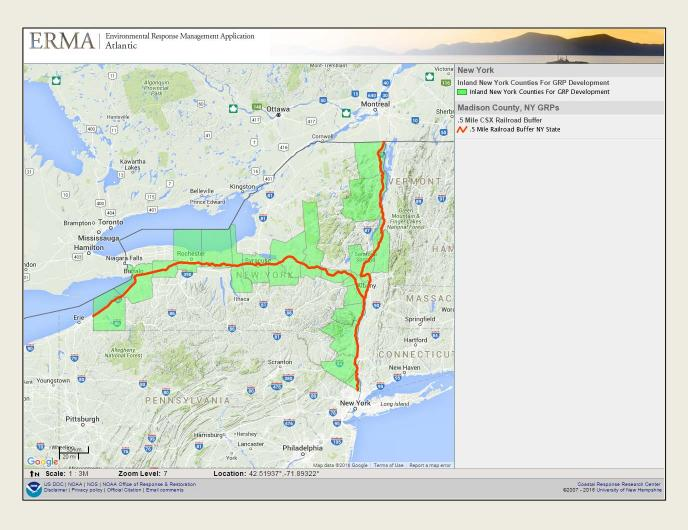
Sectors Buffalo/Detroit/Southern Lake Michigan updated April 2018 Sector Training March 2017 Sectors Detroit/Southern Lake Michigan updated March 2017

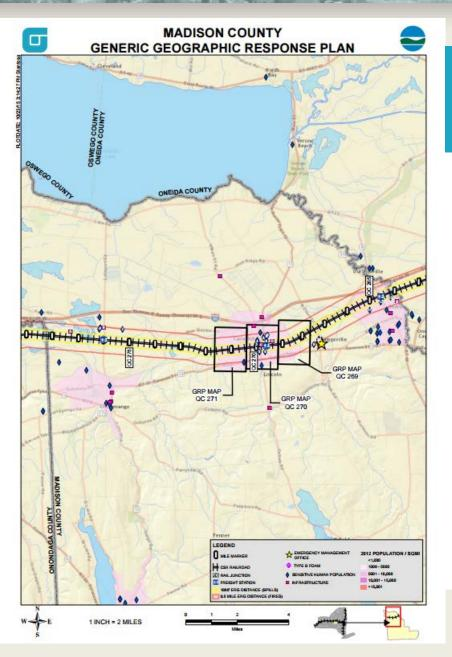
#### D13 -

California Inland Response Plans added October 2017 Oregon DEQ updated March 2018

## **New York Inland Rail GRS**

#### **COUNTIES OF INTEREST:**





#### RR Mile QC 270 -Canastota, Madison Co.

Location: Town of Lenox, Madison County Coverage Area: Village of Canastota Railroad Mile Markers: CSX 270.38 to CSX 269.16

CONTACT ALL NUMBERS BELOW							
Local Fire 📵 & Police 🗓	911/ (315) 366-2280						
National Response Center (EPA)	(800) 424-8802						
DEC Spill Response	(800) 457-7362						
CSX Railroad	(800) 232-0144						
Madison Co Emergency Mgt.	(315) 366-2789						
State Watch Center	(518) 292-2200						
Oneida Indian Nation Police 🕑	(315) 829-8100						

#### FIRE/EXPLOSION:

- □ IDENTIFY PRODUCT(S
- notify potential receptors and response contacts. REQUEST STATE WATCH CENTER TO MOBILIZE FOAM ASSETS.
- o EVACUATE 1/2 MILE.
- IF MORE THAN 3 CARS ON FIRE, EVACUATE RESPONDERS AND LET IT BURN.
- D IF 3 OR FEWER CARS INVOLVED, DOES FIRE THREATEN POPULATIONS OR CRITICAL INFRASTRUCTURE?
- 0 IF SO, FIGHT FIRE USING FOAM AND WATER, ADDITIONAL FOAM FROM STATE WATCH CENTER. UTILIZE HIGH VOLUME DRAFT POINTS IF POSSIBLE. O IF NOT, LET IT BURN, APPLY COOLING WATER TO ADJACENT CARS VIA
- O CONSIDER RUNOFF CONTROL MEASURES TO MINIMIZE HEALTH AND ENVIRONMENTAL IMPACTS.

#### SPILL/LEAK:

- a IDENTIFY PRODUCT(S).
- Q VAPORS FLAMMABLE OR TOXIC? APPLY FOAM SUPPRESSION?
- SAFELY REMOVE POTENTIAL IGNITION SOURCES.
- □ NOTIFY RECEPTOR CONTACTS—1,000 FEET DOWN WIND. EVACUATE OR SHELTER IN PLACE AS NECESSARY. D ESTABLISH SECURE PERIMETER.
- NOTIFY RESPONSE CONTACTS. RAILROAD AND/OR
- NYSDEC MOBILIZE SPILL RESPONSE ASSETS.
- D EVALUATE FLOW PATH(S). PREVENT FLOW INTO SEWERS/WATERWAYS WITH BOOM/DIKE/BERM.
- IF SPILL REACHES WATERWAYS, NOTIFY DOWNSTREAM

### SOURCES

DERAILMENT/ACCIDENT (NO

IN NOTIFY RESPONSE CONTACTS

D REMOVE POTENTIAL IGNITION

OBVIOUS FIRE OR LEAK)

D IDENTIFY PRODUCT(S)

## UNMANNED MONITORS

Primary access route: I-90 to exit 34 to Rt-135 (S. Peterboro St).

Alternative access route: From the west, Rt-13/Rt-5 (Seneca Turnpike) to Rt-13N or from the east Rt-5 (Seneca Turnpike) to Rt-13N (S. Peterboro St)

Northern railroad access: From S. Main St westward, at Railroad St. access is available along an unmaintained stone/dirt access road (Barlow St. runs to the north). Northern access to the tracks is also available eastward off S. Main St via Railroad St.

Southern railroad access: A paved walking trail (3 ft wide) provides access west of S. Main St to mile mark 171.45 and then continues west along an unmaintained path. Access from Rt-13 eastward runs through the Lenox Skate Park, continues to the intersection of Galavotti Pl. and continues eastward along dirt access road.

#### NOTIFICATION AND EVACUATION

Canastota School System:

Pat Mitchell: 315-697-8354 / 315-897-2192 Nick Campbell: 315-697-7491 / 315-897-2194

Madison County Head Start: 315-697-9833 Lil Punkkins Davcare: Jennifer Hook: 315-697-9240

Celebration Children's Center: 315-697-8680 Elder Haven Adult Day Care: 315-697-3386

Lennox Town Hall/ Canastota Village Hall: 315-697-5575 DOWNSTREAM CONSIDERATIONS
None Identified

#### ICP / STAGING

Madison County Highway Garage

139 N. Court St. Wampsville, NY 13163

Canasota Middle / High School 101 Roberts St, Canasota, NY 13032 Joseph Stag Ln Park

Joseph Stag Ln, Canasota, NY 13032 (-75° 45' 0", 43° 4' 47.0")

#### SITE AND SEASONAL CONSIDERATIONS

Canals may be frozen and/or drained during winter months. Notify NYSDEC Spill Hotline for any wildlife impacts.

Local Foam Resources: Minimal Class B foam available locally. High Volume Class B Foam Trailer:

West (30 min)- 511 South State Street, Syracuse, NY 13202 East (35 min) - 552 Bleecker Street, Utica, New York 13510 Water Drafting: Erie Canal at various location on Canal St and through municipal water hydrants.

#### WATER RESPONSE STRATEGIES

Boom: Deploy boom at first downstream location ahead of oil migration.

Canastota Creek: W. Chapel St (-75° 45' 10.0794", 43° 4' 51.6") Canastota Creek: Lewis St -75° 45' 11.16", 43° 4' 59.16" Canastota Creek: Ball Ave -75° 45' 11.16", 43° 5' 2.7594")

Canastota Creek: Wilson Ave (-75° 45' 9.72", 43° 5' 7.0794") Canastota Creek: Maple Ave 75° 45' 10.0794", 43° 5' 11.0394") Canastota Creek: Joe Stagnit Ln (-75° 45' 21.6", 43° 5' 20.04") Old Erie Canal: Buck St -75° 45' 25.56", 43° 4' 45.95")

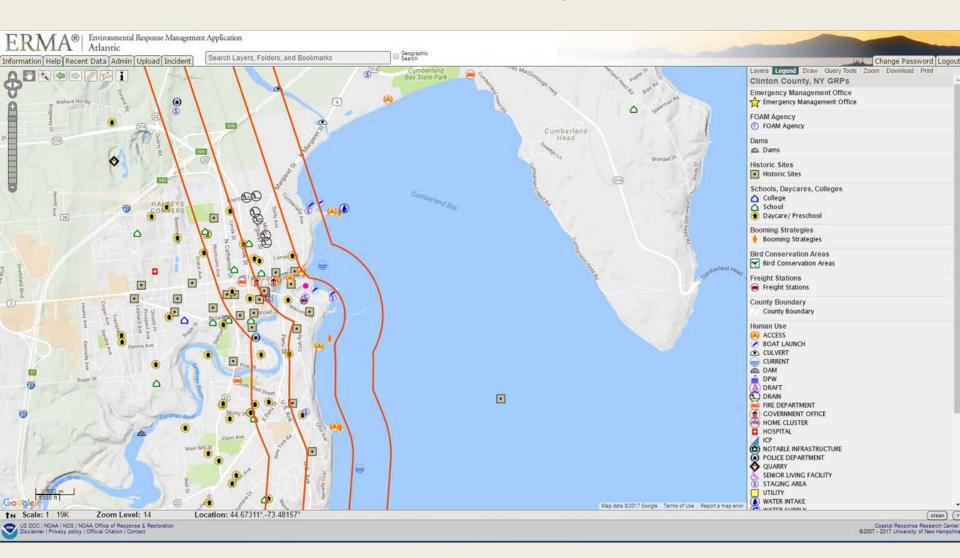
Old Erie Canal: Main St -75° 45' 17.28", 43° 4' 45.8394") Old Erie Canal: Commerce St -75° 45' 7.92", 43° 4' 45.8394") Old Frie Canal: Diamond St .75° 45' 0.36", 43° 4' 45 8394")

Old Erie Canal: West of Clark St on Canal St (North ) and Center St at Precision Reel (South)


Canasota DPW: 315-366-2221 Madison County Highway Garage: 315-366-2221 Callahan Industries: 315-697-9569

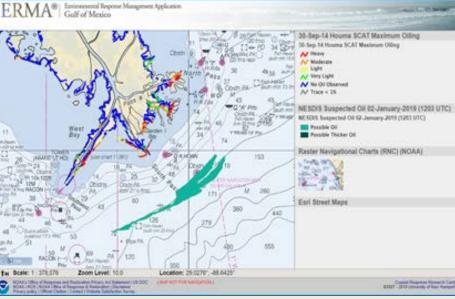
CCI: 315-697-2547

# **Clinton County, NY**

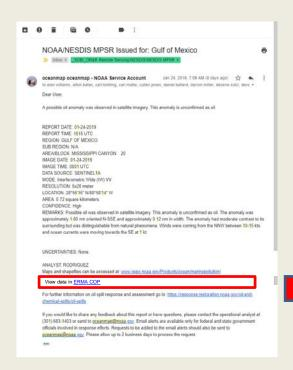


# NOAA NESDIS Remote Sensing Marine Pollution Surveillance Reports (MPSR)

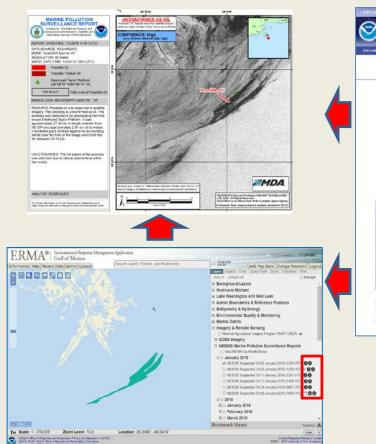




# **Automated MPSR Delivery Process**



Email delivered to subscribers with links to products AND a link to the data in the appropriate regional ERMA site





SAB website with all products and a link to regional ERMA directly to the specific MPSR layer itself More options!

#### MARINE POLLUTION SURVEILLANCE REPORT





Analysis Provided by: The National Oceanic and Atmospheric Administration/National Environmental Satellite, Data and Information Service (NOAA/NESDIS)

REPORT DATE: APRIL 10, 2017 REPORT TIME: 1345Z (0945 EDT)

ANALYST: BOLL

DATA SOURCE: RADARSAT-2 MODE: ScanSAR Wide VV RESOLUTION: 100 meter (wide)

IMAGE DATE/TIME: 4/10/2017 1053Z (0653 EDT)

#### Legend



Possible Oil

False-Positive (not oil)



Coimbra Tanker Shipwreck: [ 40"24'4" N / 72"22'14" W ]

2.7 km<sup>2</sup>

Area of Possible Oil

Possible Thicker Oil


#### **CONFIDENCE: High**

#### REMARKS:

Satellite analysis indicated a possible oil anomaly emanating from the known repeat leak source the sunken Coimbra Tanker off the coast of Long Island, NY. The anomaly was 1.7 NM in length and 0.5 NM in width.

Measured winds in the area were 10 knots and from the South. Modeled ocean currents were under 0.75 knots with variable directionality.

Confidence was High given the anomaly was connected to a point source, displayed a contrast to its surroundings, and appeared out of place.



Threats

se Research Center

of New Hampshire

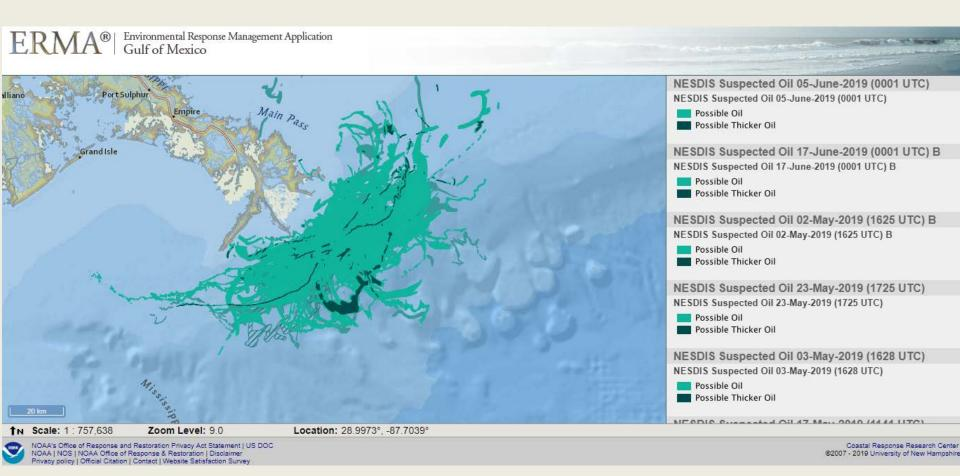
ERN



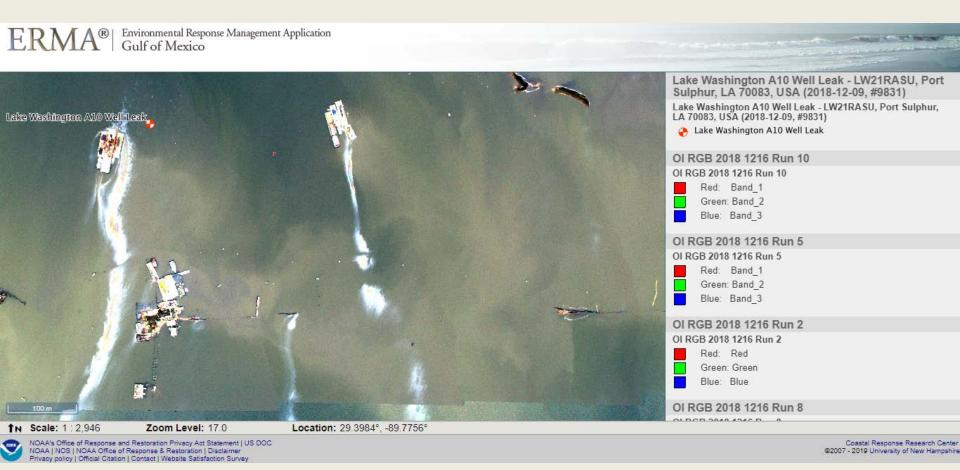




#### MC20 - Gulf of Mexico



# **Quick Turn-Around Imagery**



# **Quick Turn-Around Imagery**

ERMA® | Environmental Response Management Application Gulf of Mexico

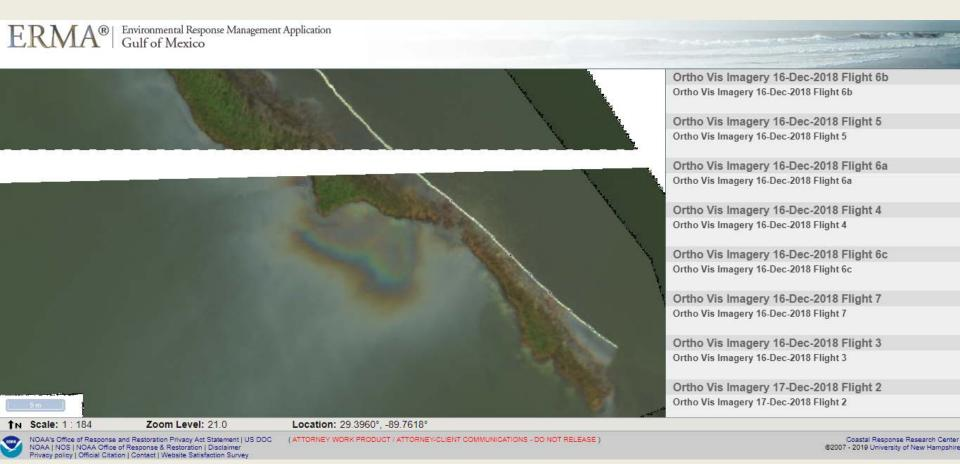


20181211\_161238/39/41\_1040\_3B\_AnalyticMS Planet 20181211\_161238/39/41\_1040\_3B\_AnalyticMS

Esri National Geographic



# **Drone Imagery**



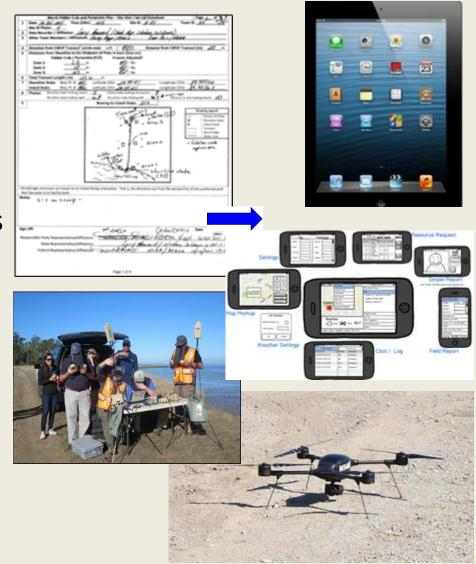
# **Evolving Data Capture**

## Paper to Digital Form

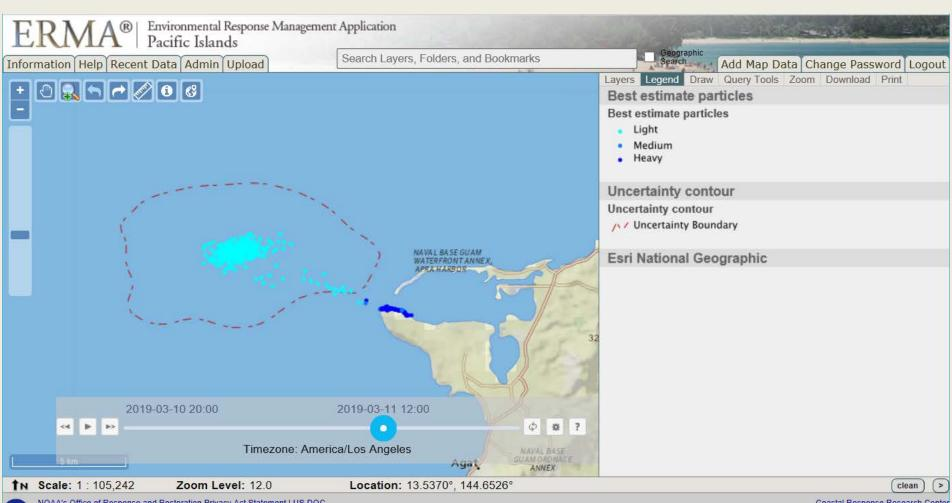
- Efficiency
- No transcription
- •Less errors
- •Less time
- Quick field data quality checks
- Quick data visualization
- Better sample tracking

#### **Considerations**

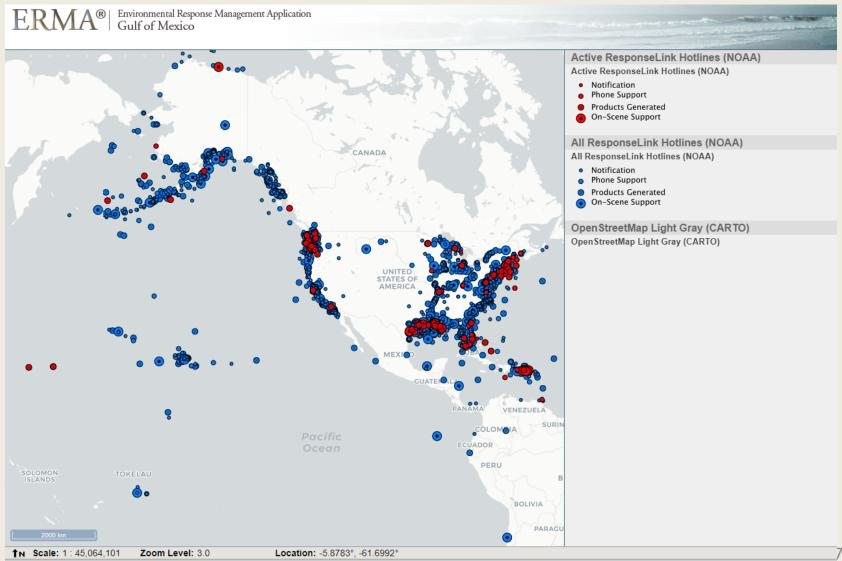
- Connected/Disconnected
- Need back up
- Technology is always evolving



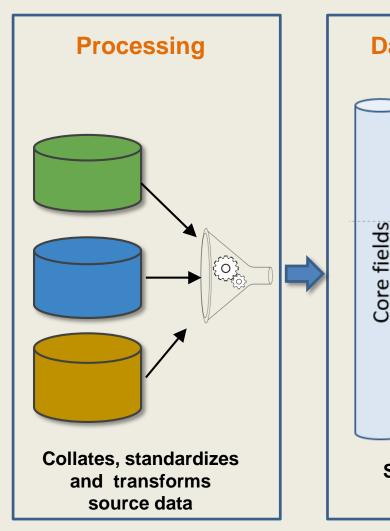
## **Time Series Enabled Data Sets**

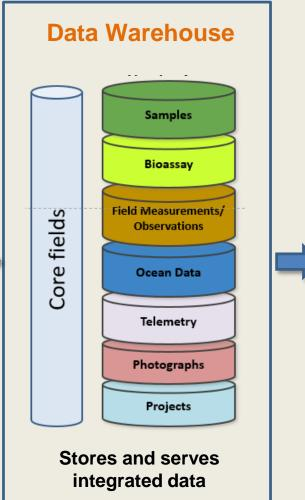


# **OR&R ResponseLink Data Feed**



## **NOAA's DIVER Interoperability**








## **DIVER Environmental Data Specification**

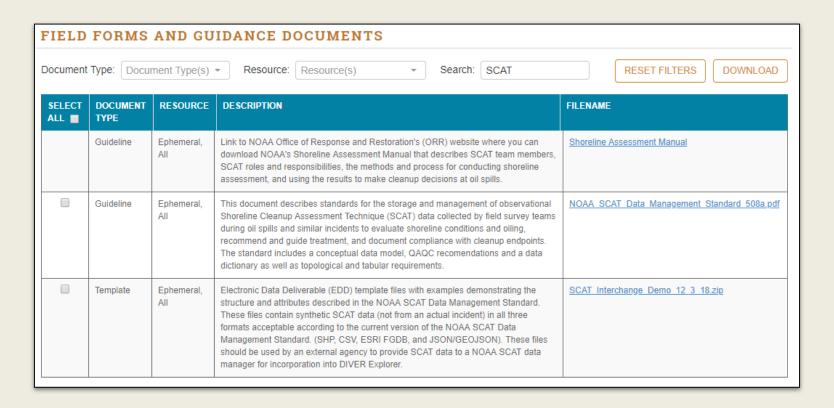
- Data Structures
- Fields and Definitions
- Valid Values
- Text for people who read; tables for cross-reference



https://www.diver.orr.noaa.gov/data-overview

## **DIVER Data Packages**

- Shoreline Cleanup
   Assessment Techniques
   (SCAT) NOAA Data Standard
- Photos Packages
  - o Photos with GPS
  - Geotagged Photos



## **DIVER - ITC Tank Fire (Texas)**

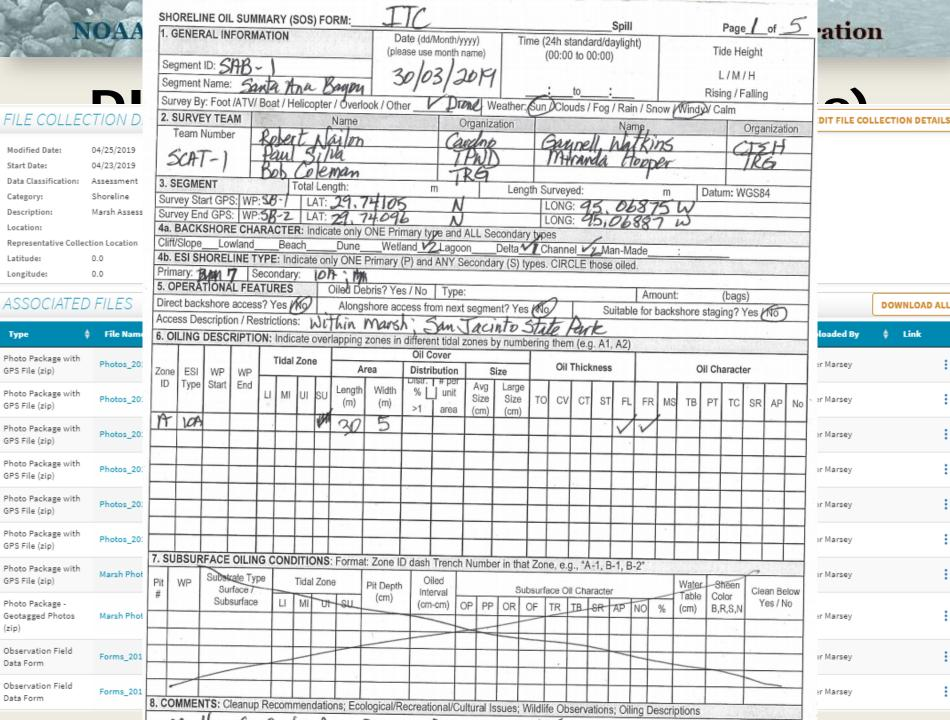
#### Recent Updates

This section of DIVER provides information on recent data updates, document uploads, new and updated activities and workspace information, and user management.



#### 875 Files / 1 Activities / 3 Workspaces / 3 Data Streams





#### **Technical Advancements**

### Interoperability

- Survey 123
- Response Manager
- DIVER
- ResponseLink
- NESDIS
- NOAA HSPO
- Trajectories (Advancing)
- Weather Tides/Currents (In Discussion)
- Marine Debris (In Discussion)

## **Data Integration**

- Our position is to build integration pathways, not attempt to force integration partners to work with what we already have.
- API tools allow all data management tasks and operations to be automated.
  - We provide an API client (written in Python) to partners that wish to integrate, and also provide some level of assistance.
- Comprehensive data import tools allow us to import data –
   even in non standard formats.

## **Data Service Interoperability**

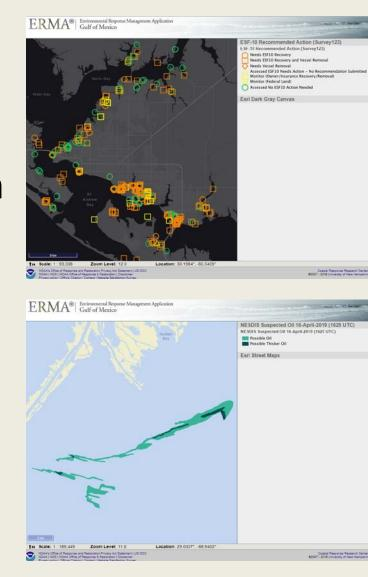
#### **Secure sharing of ERMA services**

- All ERMA data layers are available as a WMS
- Protected layers can be securely shared via WMS through a token setup
  - Individual/single layer
  - All layers associated with a specific ERMA "event"
  - Layers associated with a specific level of ERMA layer security, i.e. NOAA Sensitive Resources
  - Requires IPs to lock down to specific machines for proxies

ERMA can also use protected (u/p or token) layers from other sites using our proxy server.

#### **ERMA's Data API**

- ERMA has a data API allowing system-to-system connections
- Allows trusted partners to push data into ERMA.
  - Can create a new layer in ERMA (NESDIS MPSRs & ResponseLink)
  - Update existing layers (ESF-10 Survey123, water level stations)



## **Third Party Providers**

- Complete RESTful API allows third party integration (you tell us what to do)
  - Add new data sources
  - Upload/add data to ERMA (we host)
- We respect your authority.
  - Limit access based on organization (Federal, State, Municipality, Company, etc.)
  - Limit access based on Event Type (i.e., DWH Spill, Taylor Energy Spill)
  - Limit access based on region or a single user.
- You can keep your data (proxy services available)

#### **ERMA** down the Road

Looking to create/leverage 'dashboards' to provide real-time statistics with multiple data layers

Tighter integration with EPA's Survey123 setup for FeatureServer exchanges

Next version of ERMA will work with AWS' containers, allowing seamless dynamic scaling of server resources

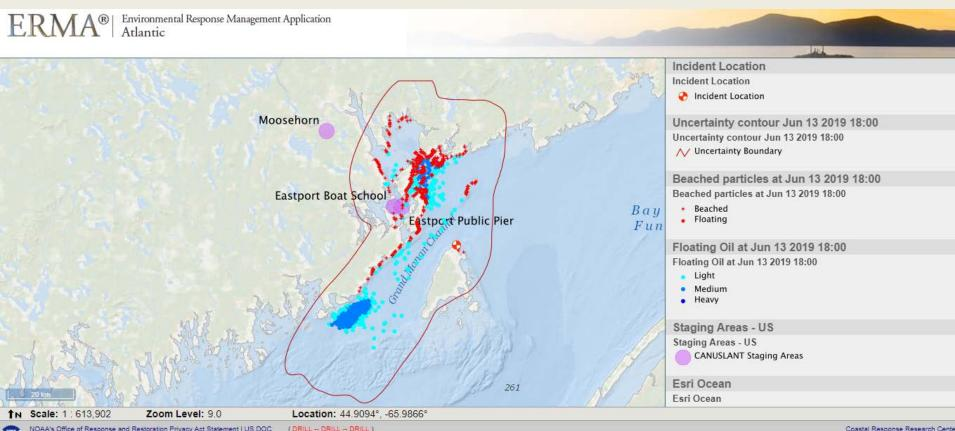
# Recent Enhancement Loading Local Data

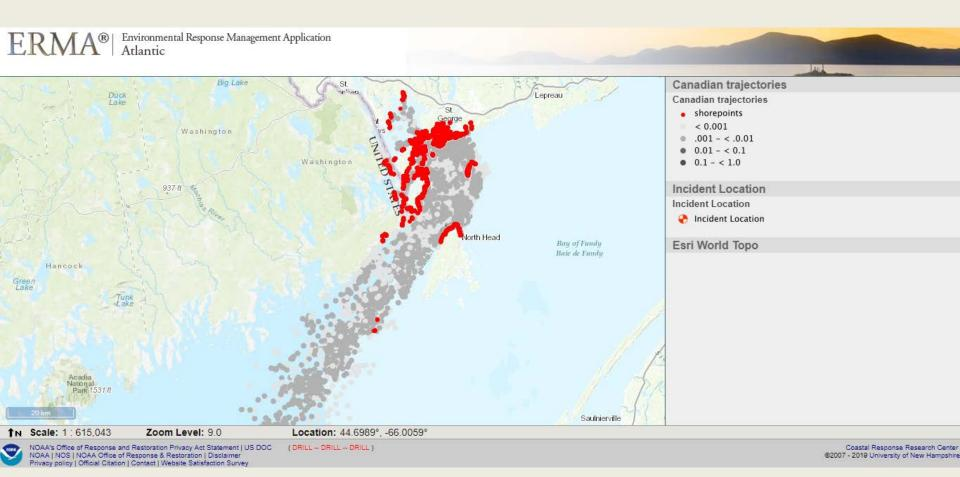
All users, including public, can load shapefiles or mapservices into ERMA.

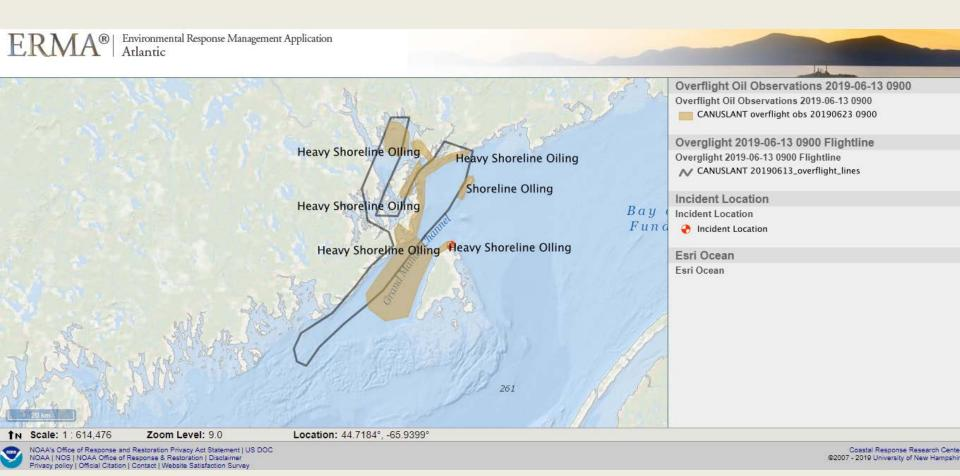
- Becomes a temporary layer in ERMA
- Stored by session or as long as browser cache is stored

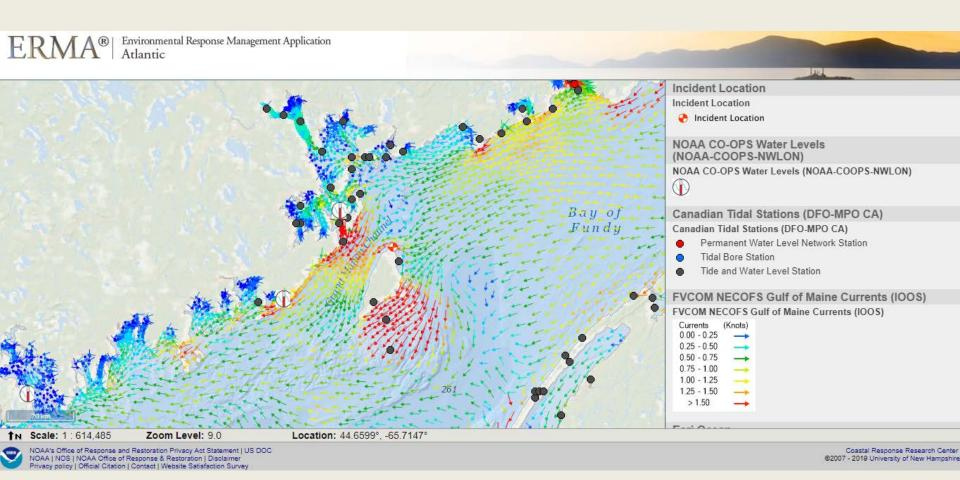


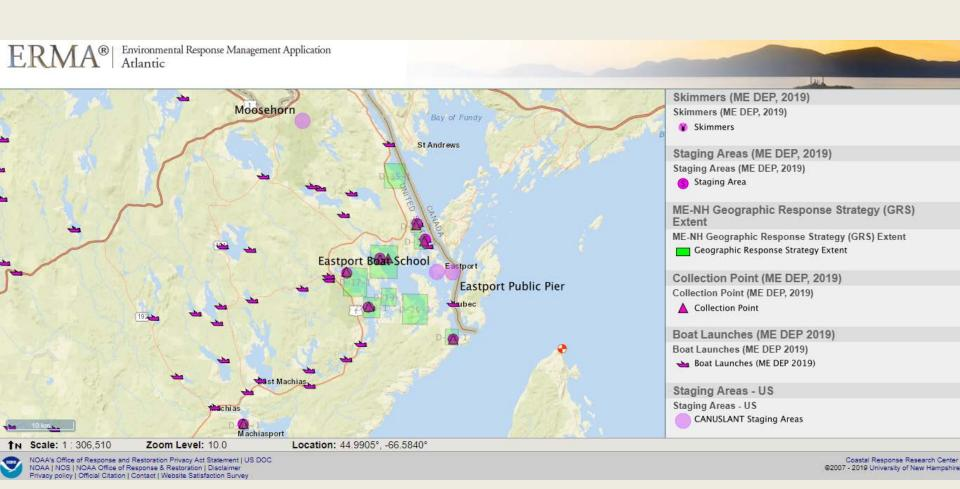
- Worked with US and Canadian Partners
  - Transport Canada, Environment Canada





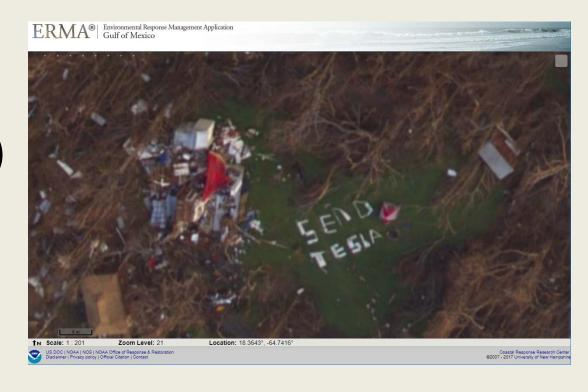




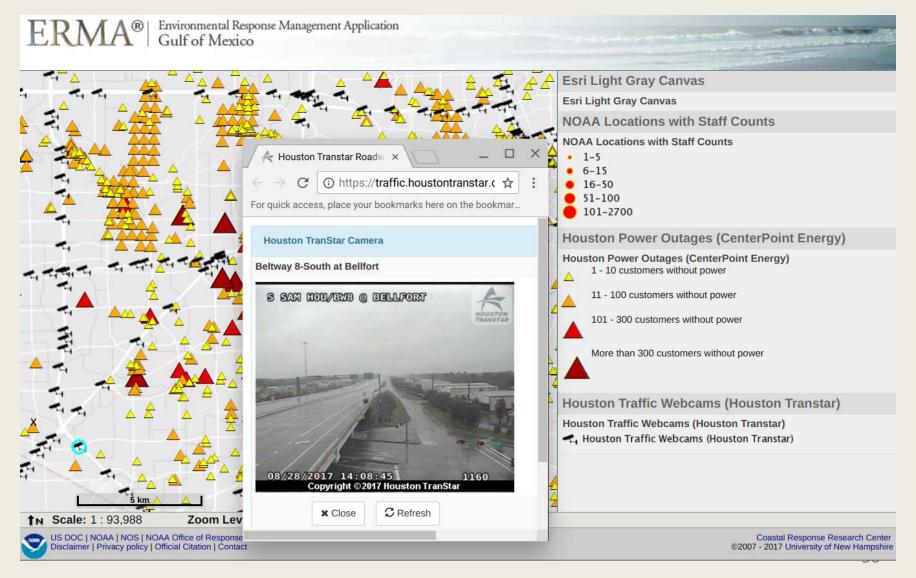


## Recent Hurricanes 2017-2018

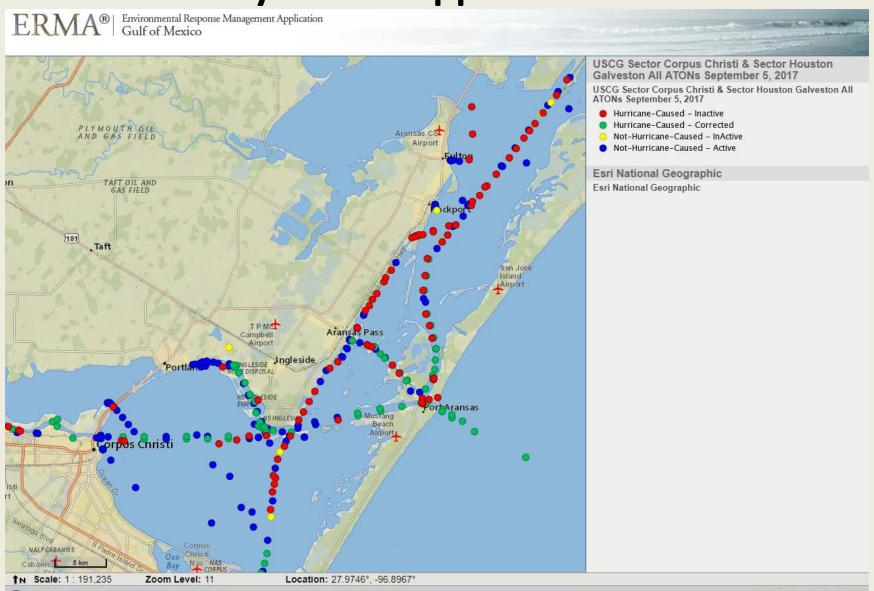
- Harvey (2017)
- Irma (2017)
- Maria (2017)
- Nate (2017)
- Florence (2018)
- Michael (2018)



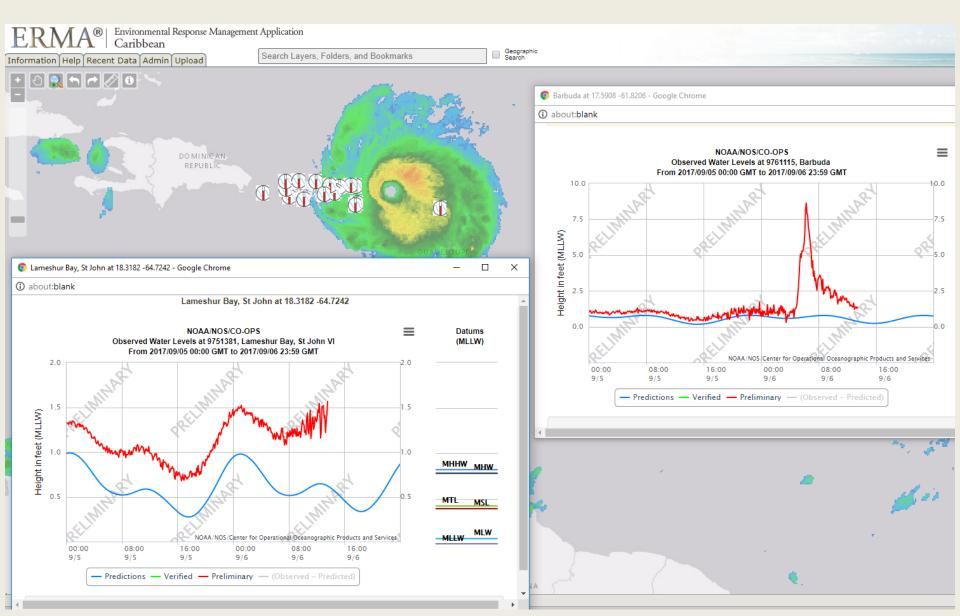
## Harvey



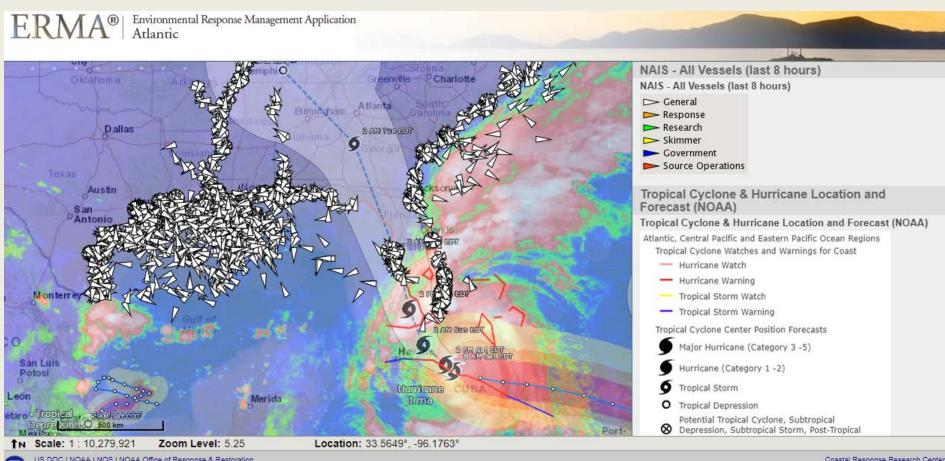
## **Harvey USCG Support for ATONS**



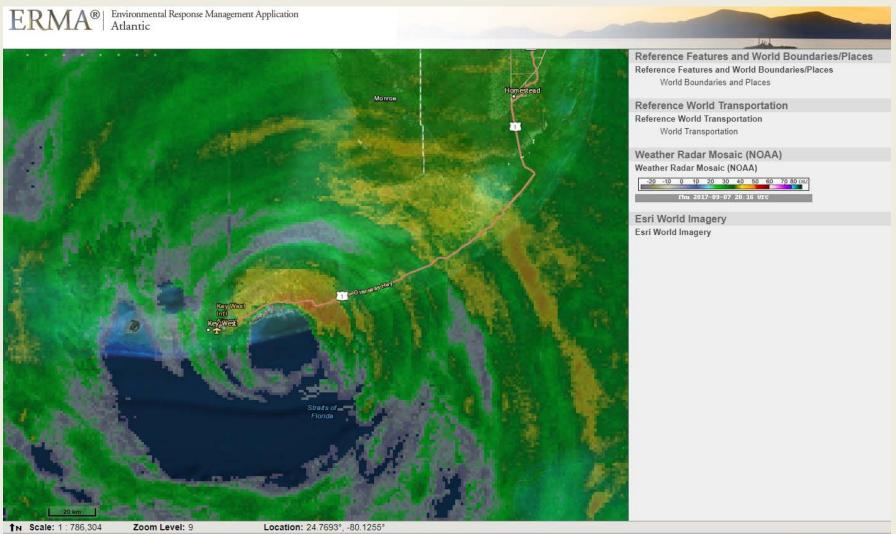
#### Hurricane Irma Water level stations 9/6, 10am



## Response and Research Ship Tracking



#### Hurricane Irma Florida Keys - Irma 9/10 - 8am



## Irma Imagery

Environmental Response Management Application Gulf of Mexico

ERMA® | Environmental Response Management Application Gulf of Mexico

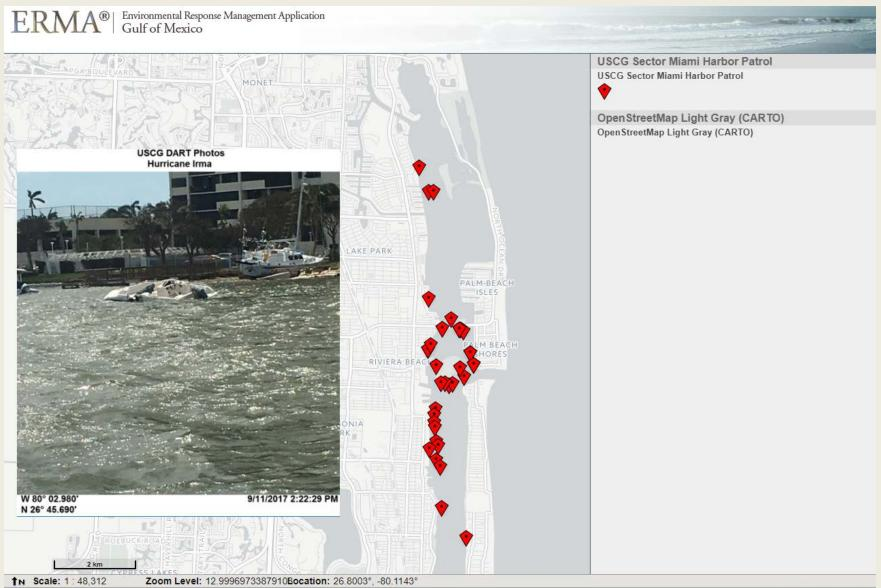


Aerial Imagery 2017-09 Aerial Imagery 2017-0912a

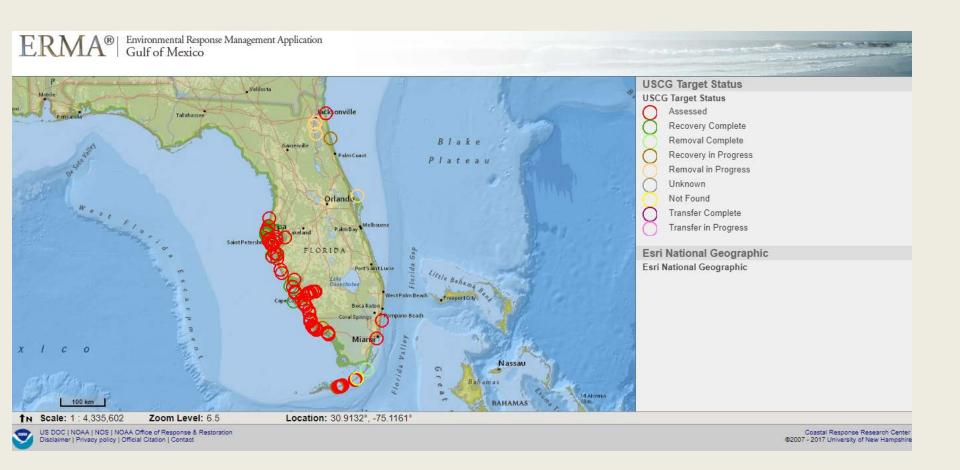


Esri World Imagery Esri World Imagery

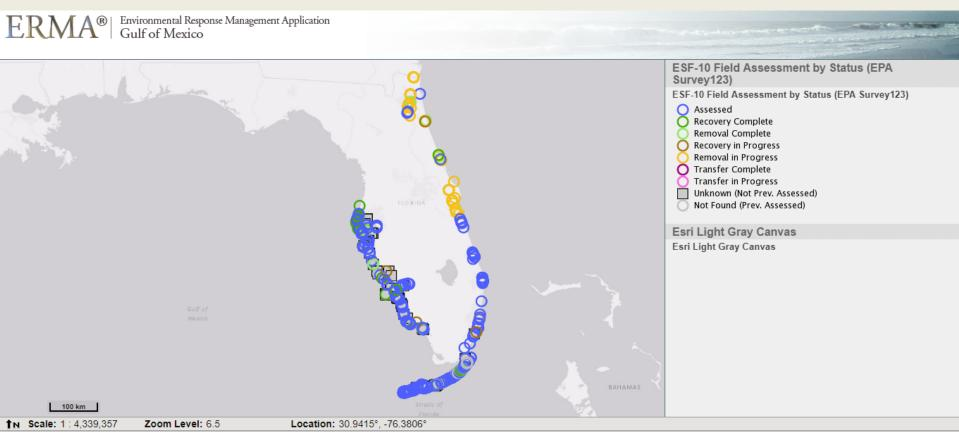
#### **Irma USCG Marine Patrol Photos**



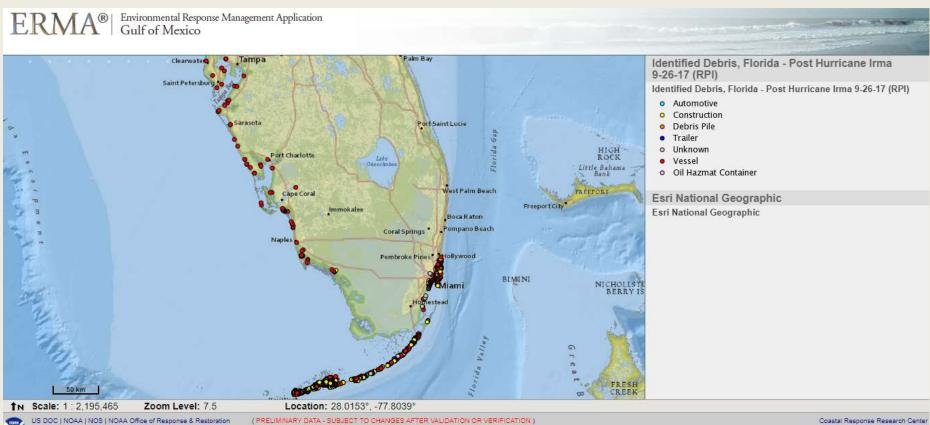
## Irma EPA & USCG Targets 09-28-17



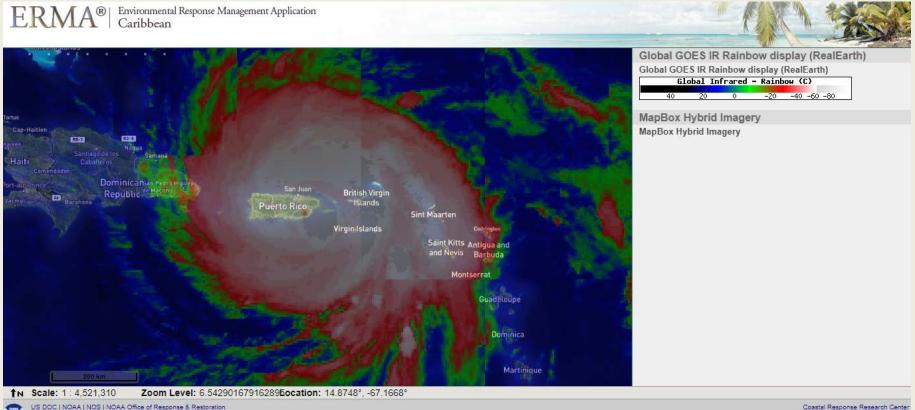
## Florida ESF-10 Assessments by Status (10-3-2017)



## **Identified Debris from Imagery 09-28-17**



# Maria Landfall, 9/20 @ 8:00 am

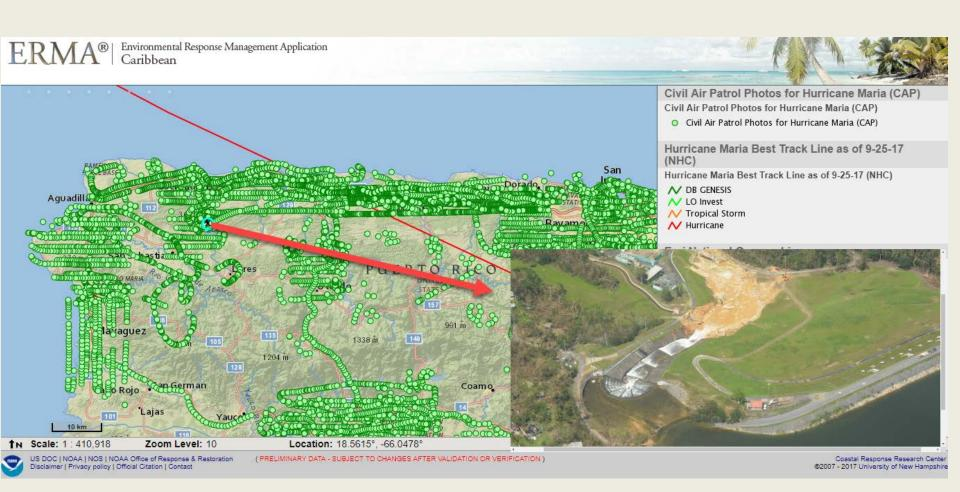




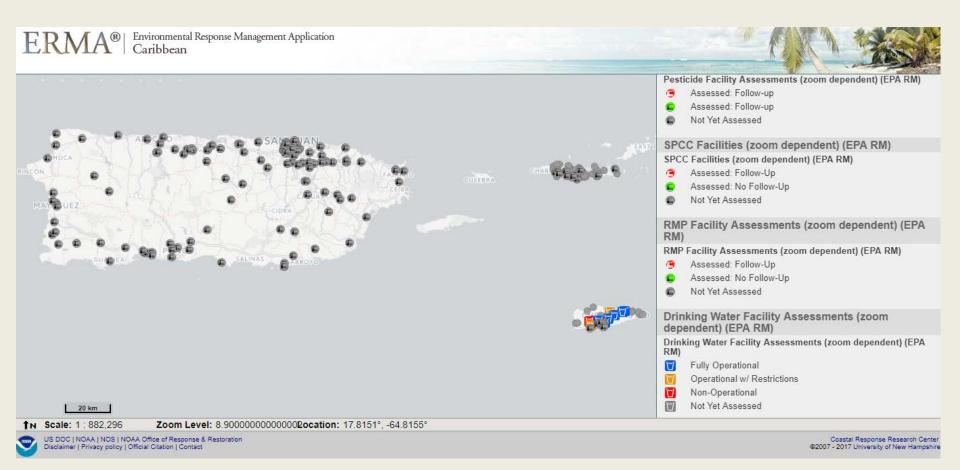
US DOC | NOAA | NOS | NOAA Office of Response & Restoration Disclaimer | Privacy policy | Official Citation | Contact

@2007 - 2017 University of New Hampshire

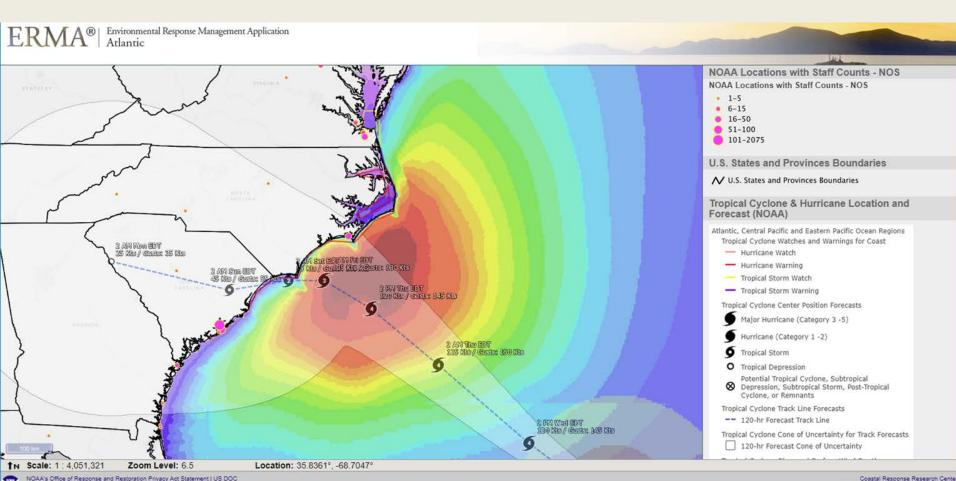
## Civil Air Patrol Photos Post Maria, Guajataca Dam



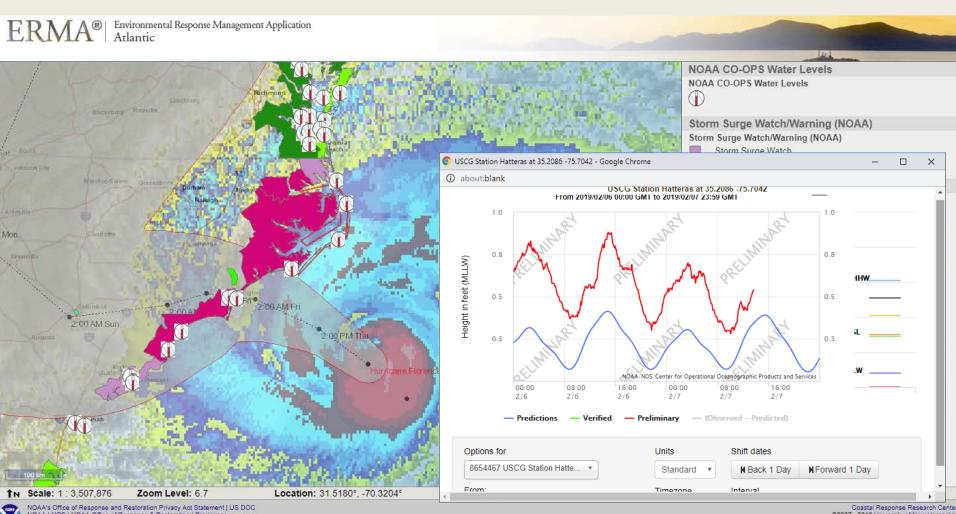
## **EPA Region 2 Response Manager Feeds 09-29-17**



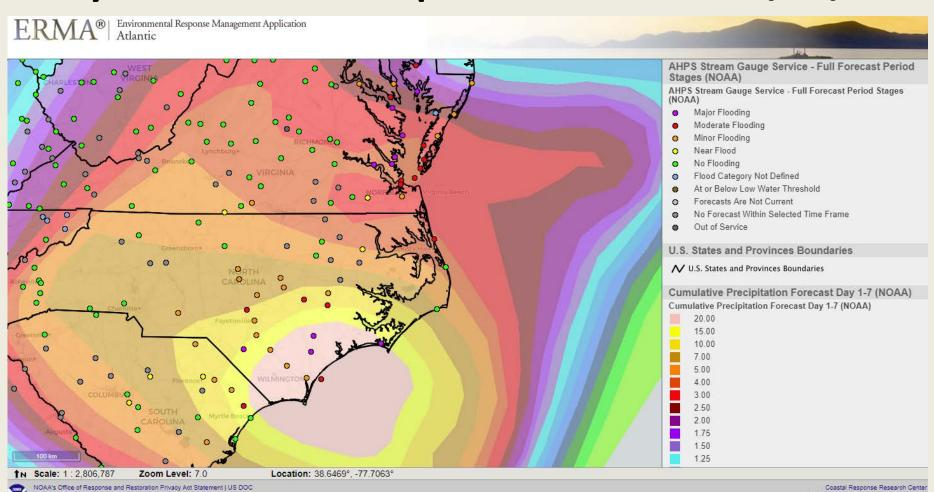
# Hurricane Florence with NOS Locations and Significant Wave Height, 72-hrs from: 9/12/18



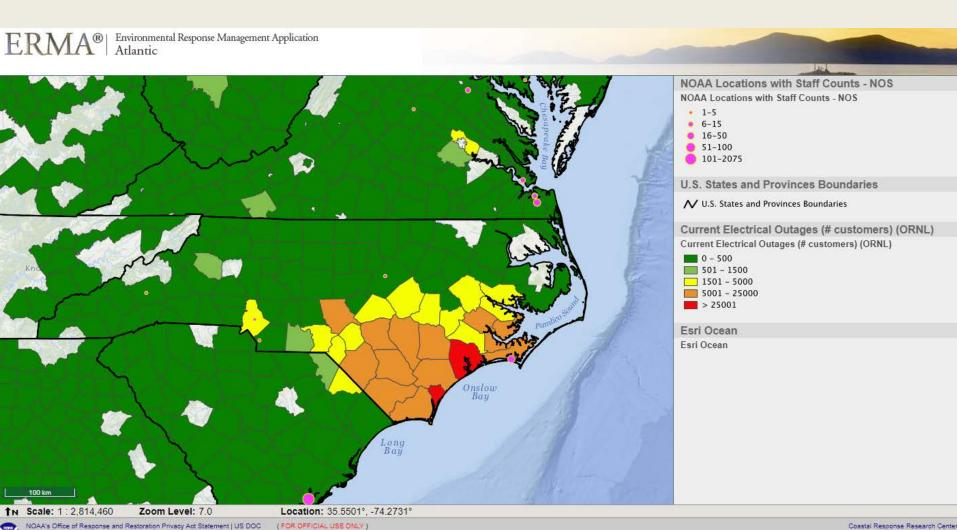
# Flooding/Storm Surge Warnings/Watches and Water Level Stations: 9/13/18, 10:00



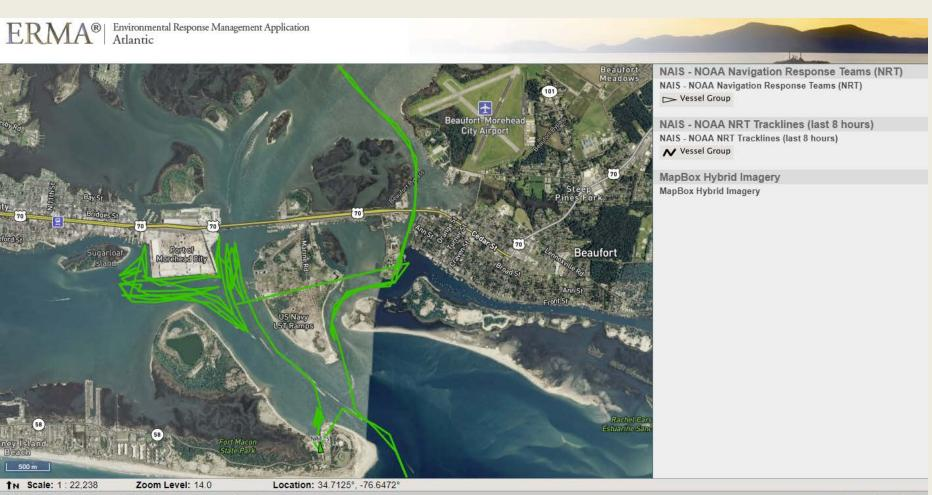
# Florence, Stream Gauge Flooding Forecast and 7day Cumulative Precipitation Forecast: 9/13/18



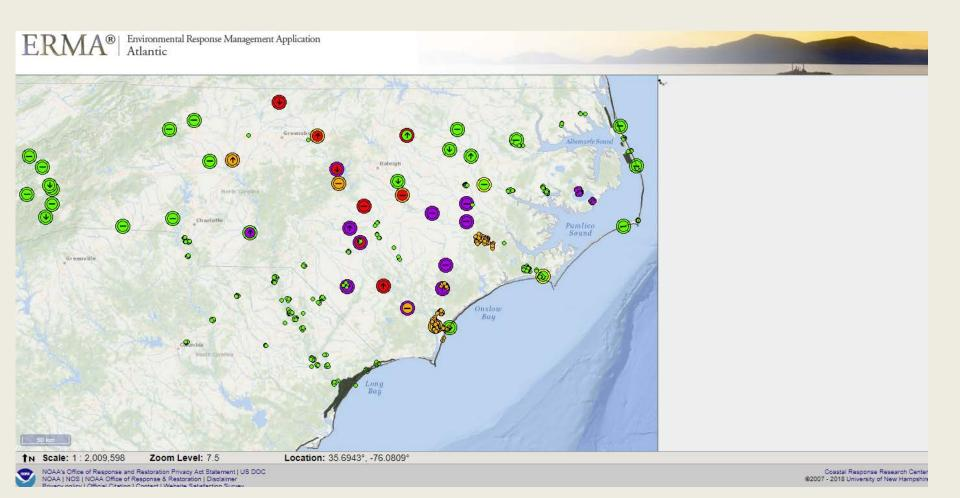
## Current Electrical Outages: 9/18/18, 07:00




## Florence, NRT-5 transit: 9/17/18, 08:00-16:00



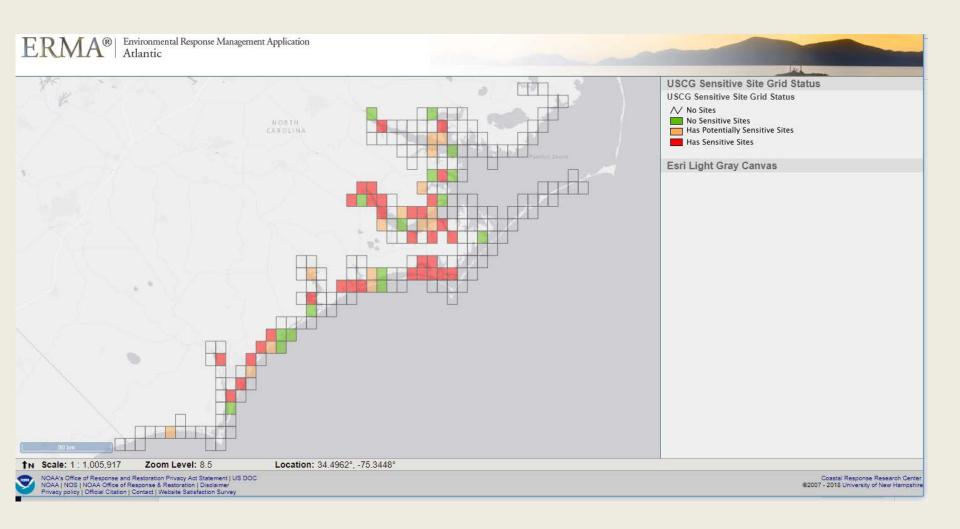
# Florence, NOAA NGS Photography, CAP Photography and NC Stream Gauge Status, 9/18/18



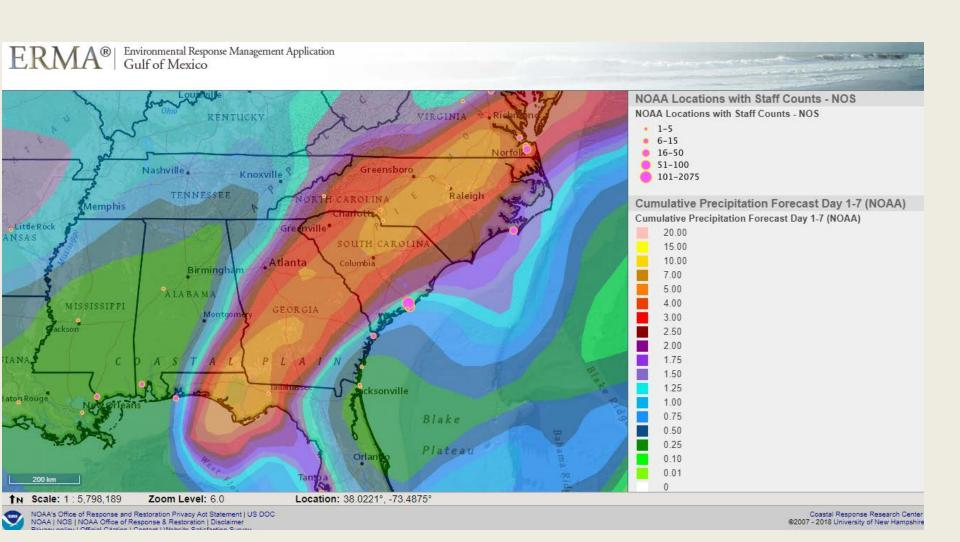
Emergency Support Function 10 Target Status (ESF-10, Oil and Hazardous Materials), with status grid: 10/12/18



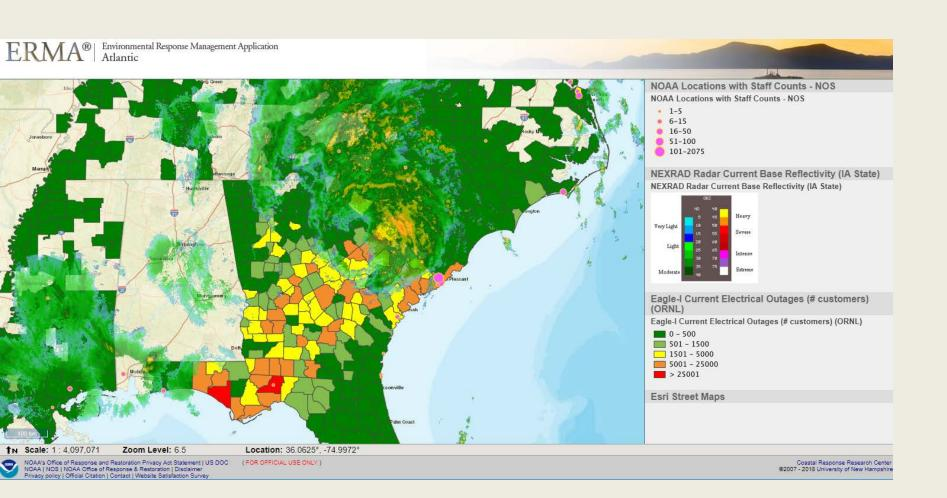
## Florence, ESF-10 Sensitive Site status grid: 10/12/18



## **Hurricane Michael**



## **Hurricane Michael**



#### **Hurricane Michael**



Civil Air Patrol Photos for Hurricane Michael (CAP)

Hurricane Michael NICB Aerial Imagery (NICB) Hurricane Michael NICB Aerial Imagery (NICB)



Hurricane Michael NOAA Imagery 2018-10-14a Hurricane Michael NOAA Imagery 2018-10-14a Hurricane Michael NOAA Imagery 2018-10-11 Hurricane Michael NOAA Imagery 2018-10-11



Homosassa Sp

Esri National Geographic

Hurricane Michael NOAA Imagery 2018-10-12b Hurricane Michael NOAA Imagery 2018-10-12b Hurricane Michael NOAA Imagery 2018-10-11 Hurricane Michael NOAA Imagery 2018-10-11

tn Scale: 1:1,718,529 Zoom Level: 7.8 Location: 31.6042°, -82.8804°



Coastal Response Research Center ©2007 - 2018 University of New Hampshire